# lake ontario pari

public forum #3 · july 10<sup>th</sup>, 2008

OVERVIEW OF LAKE ONTARIO PARK MASTER PLAN OUESTIONS OF CLARIFICATION NEXT STEPS IN PLANNING PROCESS

AGENDA

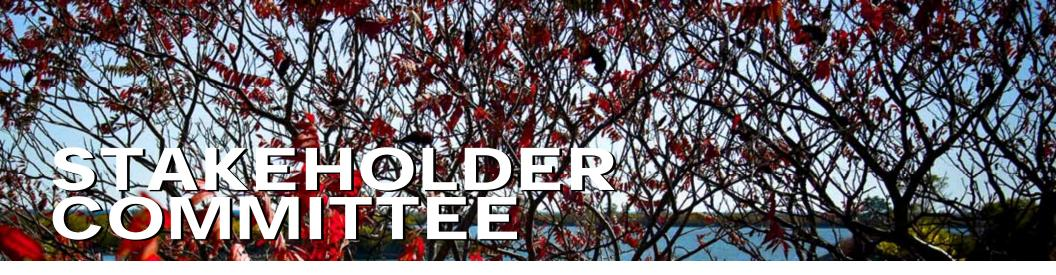


#### field operations

Schollen & Company Inc. Kidd Consulting Hamilton, Rabinovitz & Alschuler North-South Environmental Nina-Marie Lister CCL/IBI Poulous and Cheung Archaeological Services Inc. Unterman McPhail Associates



Waterfront Toronto Environment Canada Toronto Parks Forestry Recreation (PFR) Toronto And Region Conservation Authority (TRCA) Toronto Economic Development Corporation (TEDCO) Toronto Planning Toronto Port Authority (TPA) Toronto Ward Councilors Toronto Waterfront Secretariat Toronto Water



ABTP Neighbourhood Liaison Committee Aquatic Park Sailing Club Ashbridge's Bay Yacht Club Balmy Beach Club (BBC) Beaches Lions Club Beacon of the Ancestors Foundation Council of Commodores Friends of the Spit Navy League Outer Harbour Sailing Federation (OHSF) Portlands Action Committee R.C. Harris Filtration Plant Public Advisory Committee South Riverdale Health Centre Toronto Cycling Committee Toronto Field Naturalists Toronto Field Naturalists Toronto Hydroplane & Sailing Club(TH&SC) Toronto Ornithological Club West Don Lands Committee



#### **24-MONTH PROCESS IN 3 PHASES**

1 review, outreach & programming (April – Sept 2006)

Public Forum #1 June 2006

2 vision, planning & design (Sept 2006 – Jan 2007)

Public Forum #2 January 2007

3 feedback, revision & implementation strategy (Jan 2007 – July 2008)

Monthly Steering Committee Meetings Bi-monthly Stakeholder Committee Meetings Public Forum #3 July 2008





#### lake ontario park 925 acres



- Co





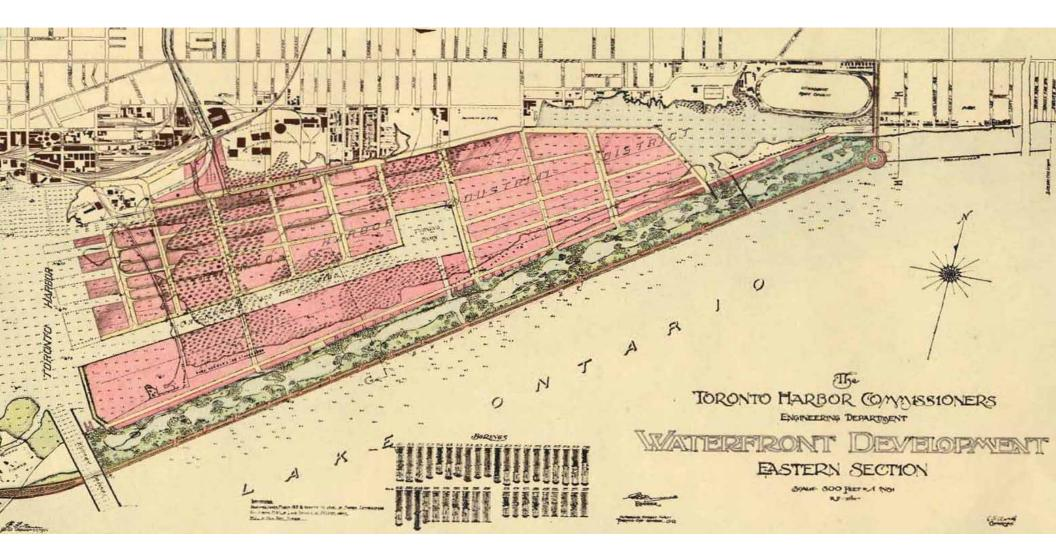
ORIGINAL SHORELINE WAS DEFINED BY FISHERMAN'S ISLAND, A SAND BAR THAT SHELTERED THE INNER HARBOUR AND ASHBRIDGE'S BAY, A 1,300-ACRE MARSH

THE PROTECTED HARBOUR AND MARSH FULL OF FISH AND GAME WERE PRIMARY REASONS FOR THE FOUNDING OF TORONTO

### HISTORIC "SETTLEMENT"

### HISTORIC MARSH

INPORT BOOM



#### ASHBRIDGE'S BAY WAS FILLED TO CREATE THE PORT AND TREATMENT PLANT







# 1. cherry beach

NORTH SHORE 29ha / 72ac





## 2. north shore

OUTER HARBOUR WATER PARK 302ha / 746ac





## 302 ha / 746 ac

OUTER HARBOUR MARINA 21ha / \$2ac





## 4. outer harbour marina

TOMMY THOMPSON PARK 136ha / 336ac





# 5. tommy thompson park

BASE LANDS 38ha / 94ac





### 6. base lands

#### 38 ha / 94 ac

ASHBRIDGES BAY TREATMENT PLANT 38ha / 94ac (her the the the the the






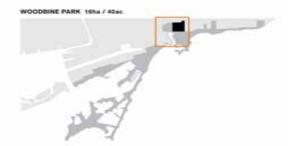
## 7. ashbridge's bay treatment plant

ASHBRIDGE'S BAY PARK 45ha / 111ac





## 8. ashbridge's bay park





### 9. woodbine park

#### 16 ha / 40 ac

EASTERN BEACHES 22ha / 54ac





### 10. eastern beaches

#### 22 ha / 54 ac





# 11. kew gardens





# 12. pantry park







### 13. r c harris filtration plant 8 ha / 20 ac

### SITE QUALITIES & CHALLENGES

#### THEMES FROM EARLY PUBLIC INPUT

- 1 rural cottage: sense of the unknown, rough and remote
- 2 heterogenous mix: diverse parcels, unsanitized by design
- 3 open and public: park for the whole city
- 4 generous habitat: water quality and green connectivity
- 5 outdoor education: non-didactic, experiential approach
- 6 city orientation: strong linkage north-south and east-west
- 7 lake orientation: varied edge and microclimates
- 8 active use: mix of "big nature," water sports, rec and culture

#### **URBAN WILD**

provide generous wilds and ecological infrastructure for the city, as well as unusual experiences of nature

make visible the Canadian imperative for the protection and development of ecological assets

#### **DYNAMISM OF THE LAKE ONTARIO SHORELINE**

the long, crenulated shoreline creates opportunities for a uniquely diverse array of waterfront experiences, habitats and activities

build on the dynamism of the Lake's edge to create a park that is alive and changing

CHANGE IN CONTEXT AS PORT LANDS BECOMES MAJOR URBAN CENTRE

a new community of over 40,000 residents will bring many more people to the park area to work, shop and recreate

CREATIVE RESPONSE TO SITE MANAGEMENT the lake ontario park site has a legacy of industrial and port uses

the park design incorporates a range of strategies for responding to poor soil conditions to create design features and approaches

#### UNIFIED ENSEMBLE

pull together disparate sites to create a unified ensemble while retaining a great deal of difference in the character and programming of its components

## THE MASTER PLAN



### THE MASTER PLAN PRIMARY GOALS

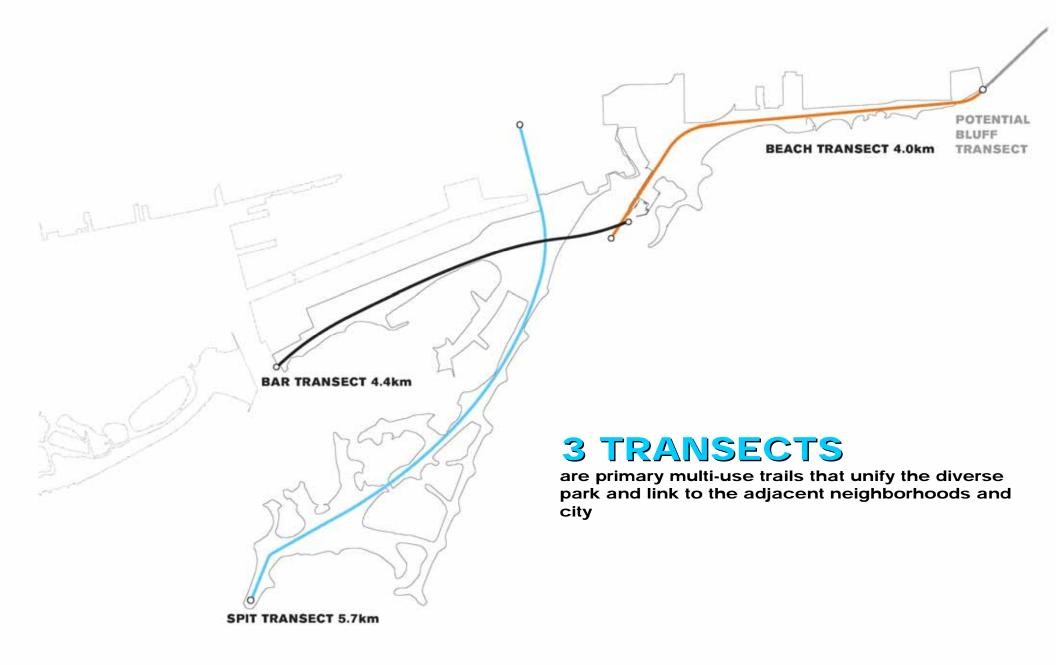
- **1 Promote a bold, flexible and resilient landscape framework.**
- 2 Create a vibrant lakefront of distinctive activities and unique water-oriented programming.
- **3** Build a connective circulation system to unify the large park.
- 4 Cultivate a rich mosaic of terrestrial and aquatic life that becomes the center of a continuous regional greenway.
- 5 Create a realistic, low-maintenance and sustainable landscape.
- 6 Preserve and amplify the remarkably unique settings.

### PROMOTE A BOLD, FLEXIBLE & RESILIENT LANDSCAPE FRAMEWORK

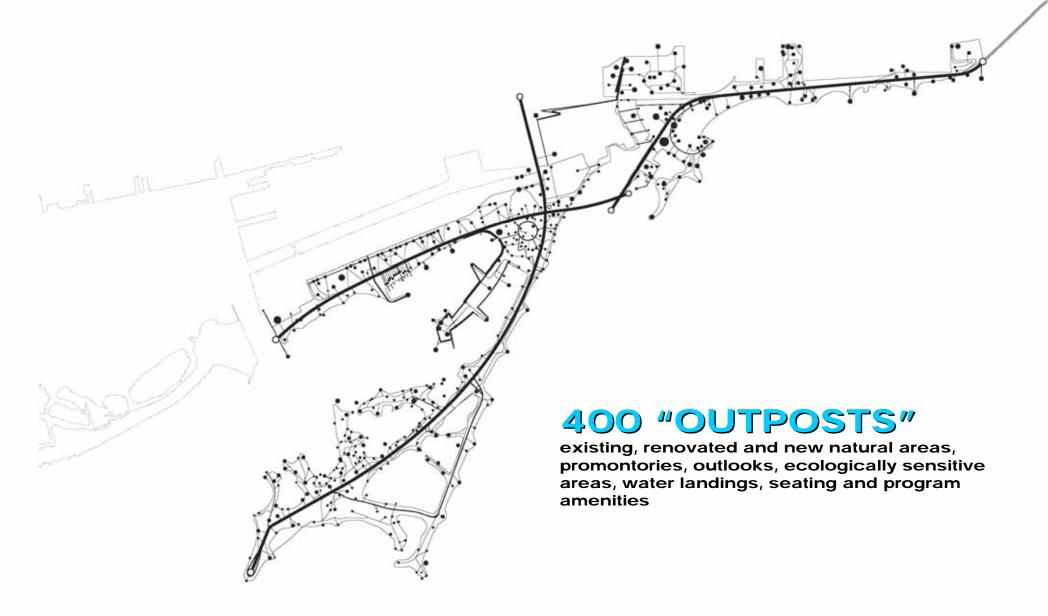
## **5 ORGANIZING IDEAS**







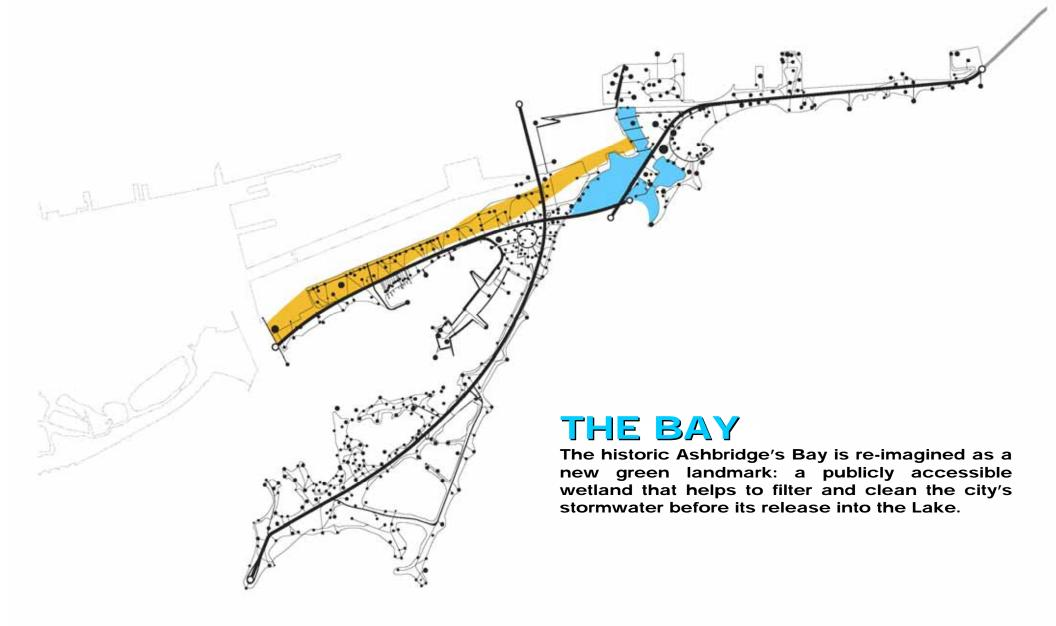
### TRANSECTS





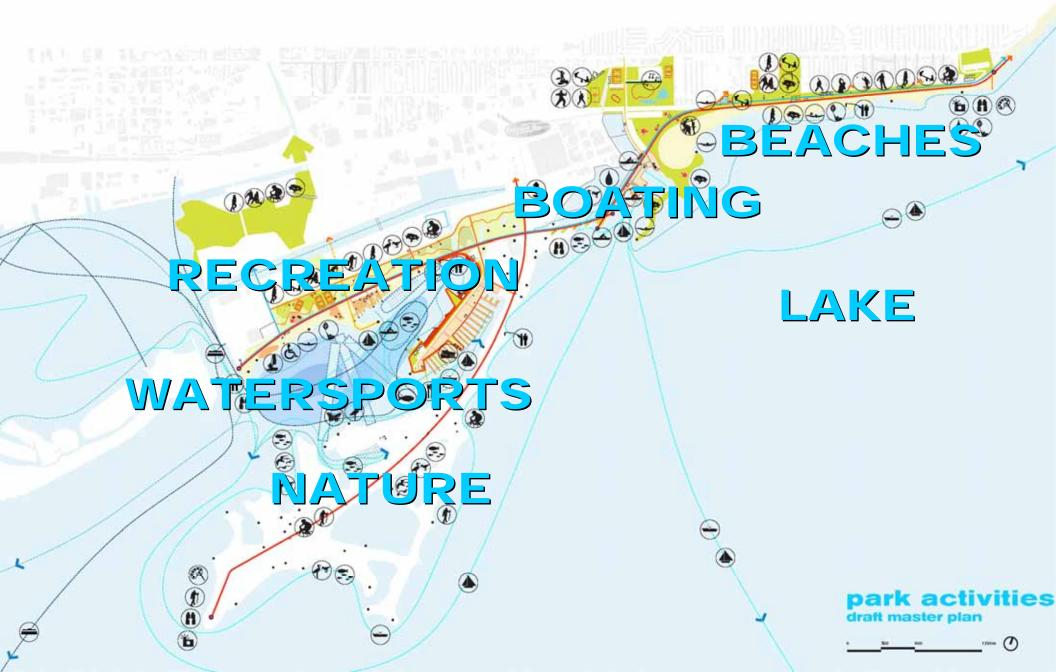








### CREATE A VIBRANT LAKEFRONT OF DISTINCTIVE ACTIVITIES



## ACTIVE SPORTS

Strange and a state of the second second

## WATER SPORTS



# PICNIC SITES

# ECO-OUTPOSTS



## CULTURE & ARTS

## PERFORMANCES

## FLEXIBLE AMENITIES

## ELEMENITAL NATURE

## ELEMENTAL NATURE

N /A BARD I'S PAR SALE

-Weilands -Successional Meadows -Deciduous Forest -Swamp Forest -Nesting Sites



PASSIVE ACTIVE BOATING

50% ATURAL AREAS APR. 495AC •Sport Fields •Multi-use Fields •Multi-use Trails

DASSIVE



NATURAL AREAS

-Open lawn areas -Open meadow areas -Paihs, irails, boardwalks -and piers -Playgrounds -Beaches

### 35% PASSIVE

ACTIVE

NATURAL AREAS

-Boai clubs -Boai launches -Boai docks -Kayak & canoe landings

rouble of MARS

PASSIVE

5% BOATING

ACTIVE

NATURAL AREAS

SILVER BIRCH CANOE STORAGE O

**O BALMY BEACH CLUB** 

BEACHES LIONS CLUB O€O BEACHES LIONS CLUB / BALMY BEACH CLUB LEAGUE TO HYDROPLANE AND SAILING CLUB ASHBRIDGE'S BAY PUBLIC BOAT LAUNCH O ASHBRIDGE'S BAY SMALL CRAFT AND CANOE LAUNCH FUEL DOCK **OASHBRIDGE'S BAY YACHT CLUB** O FUEL DOCK O BALMY BEACH CANOE CLUB O NAVY LEAGUE

BAYSIDE ROWING CLUB O

**OGREAT WHITE NORTH DRAGON BOAT CLUB** 

TORONTO MULTI-HULL SAILING CLUB OUTER HARBOUR CENTREBOARD CLUB WESTWOOD SAILING CLUB ST. JAMESTOWN SAILING CLUB MOOREDALE SAILING CLUB WATER RATS SAILING CLUB

TORONTO WINDSURFING CLUB O

KITEBOARDING AND RIGGING AREAO

**OPUBLIC BOAT LAUNCHES O** TORONTO HYDROPLANE AND SAILING CLUE

**OOUTER HARBOUR MARINA** 

**O** GREAT WHITE NORTH DRAGON BOAT CLUB

OHANLAN BOAT CLUB

legend

BOAT CLUB LOCATION UNCHANGED

O BOAT CLUB MOVES TO NEW LOCATION

BOAT CLUB PROPOSED NEW LOCATION

O AQUATIC PARK SAILING CLUB

#### boating draft master plan



#### **BUILD A CONNECTIVE CIRCULATION SYSTEM TO UNIFY THE LARGE PARK**

## CONNECTIVITY

I

n

10.00

ACCESSIBLE

- LOP should be largely car free
- promote Unwin Avenue as a park drive
- pedestrians & cyclists have precedence

#### legend

- - - - SHUTTLE PARKING



#### Lake Ontario Park should be largely car free

- focus parking at the perimeter
- balance demand with shuttle & LRT
- utilize temporary, shared & off-site parking
- promote permeable surfaces & shade canopy

#### legend



 $\overline{}$ 



- prioritize light rail as transportation focus
- establish park shuttle
- utilize water-based connections
- create clear, hierarchical network of trails

#### legend



city connections draft master plan

- create a clear, hierarchical network of trails
- create a diversity of trail experiences
- increase access to the water's edge
- ensure accessibility to all facilities and swimming beaches

#### legend





### TRANSECTS

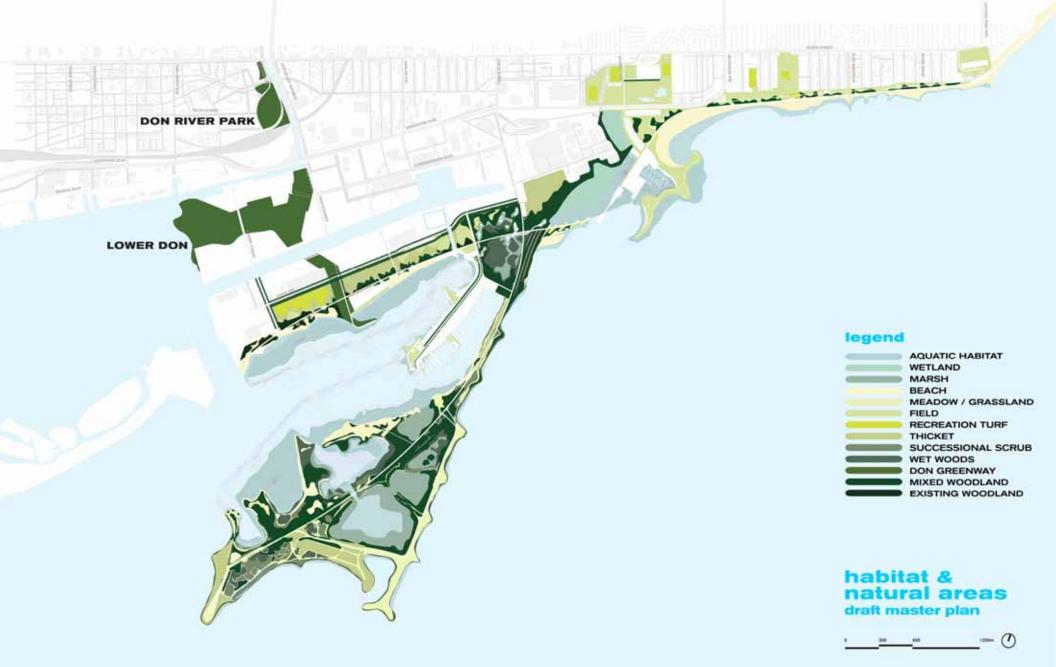
MARTIN GOODMAN TRAIL

MULTI-USE & SPECIALIZED TRAILS

SPECIALLY DESIGNATED & SEASONAL TRAILS

# CULTIVATE A RICH MOSAIC OF TERRESTRIAL & AQUATIC LIFE





- preserve existing canopy cover
- preserve significant cultural stands (cottonwoods at Cherry Beach)
- use species well-suited to the shoreline



# CREATE A REALISTIC & SUSTAINABLE LANDSCAPE

# LANDSCAPE IN PROCESS

# UTILIZE AVAILABLE RESOURCES

# PRESERVE AND AMPLIFY THE REMARKABLY UNIQUE SETTINGS







# 6 AREAS OF THE PARK



#### THE BAR

extended beaches & waterside access, Don connection and water taxi landing

**OUTER HARBOUR** 

CHERRY STREET GATEWAY FIRST NATIONS GROVE SOCCER & MULTI-USE FIELDS HIKING, CYCLING, RUNNING CROSS COUNTRY TRAILS EXPANDED NATURAL AREAS EXTENDED BEACHES PASSIVE OPEN FIELDS NEW PICNIC AREAS PROMONTORY AT EASTERN GAP



THE BAR, CHERRY BEACH AND NORTH SHORE draft master plan

\*\*\*\* (T)



MULTI-USE & SPECIALIZED TRAILS

INCREASED CANOPY COVER

# PRESERVED BEACHES

**OFF-LEASH DOG AREA** (ON-GOING STUDY WITH STAKEHOLDERS, CITY & DESIGN TEAM)

#### THE NORTH SHORE

Water sports and waterfront recreation in a "cottage" setting

**OUTER HARBOUR** 

SAILING & PADDLING CLUBS DON GREENWAY IMPROVED WATER ACCESS EXTENDED BEACHES NEW PICNIC AREAS PRESERVED USES & NEEDS OF BOATING AREAS



#### THE BAR, CHERRY BEACH AND NORTH SHORE draft master plan



# COMMUNITY BOATING CLUBS

### (EAST OF COMMUNITY BOATING CLUBS)



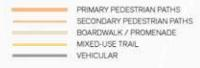
### THE MARINA PENINSULA

Public water access and views along an active recreation deck

OUTER HARBOUR

SPECTATOR TERRACES ADVENTURE CENTRE NEW FISHING PIERS NEW KAYAK LANDINGS SMALL WATERFRONT CAFÉ RELOCATED BOAT CLUBS RELOCATED BOAT LAUNCH

WATERFRONT PROMENADE



#### THE MARINA PENINSULA draft master plan



# NEW RECREATION DECK & SPECTATOR OUTPOSTS

**FLOATING DOCKS & LANDINGS** 

2.3

d

16.54

ma

FREE

### WATERFRONT CAFÉ





- PFR daycamps (eco-camps); orientation point for tours; referral to boat clubs;

- bike, canoe & kayak rentals; •

fishing; •

rat

WATERFRONT ADVENTURE CENTRE

#### THE BASE LANDS

0

Accessible "urban wilderness" centered around wet woods and marsh

OUTER HARBOUR

LAKE ONTARIO

BIRDING & WILDLIFE OBSERVATION WILDLIFE HABITAT WETLAND WATERWAY TRAILS & FOOTPATHS MARSH & OPEN WATER WETWOODS UPLAND FOREST

> PRIMARY PEDESTRIAN PATHS SECONDARY PEDESTRIAN PATHS

### THE BASE LANDS draft master plan

O



WETLAND INTERPRETIVE ROUTE

WETLAND WATERWAY & INTERPRETIVE ROUTE

#### **TOMMY THOMPSON PARK**

Wild successional landscapes and habitats correspond with the Tommy Thompson Park Master Plan prepared by TRCA

OUTER HARBOUR

LAKE ONTARIO

#### BIRDING & WILDLIFE INTERPRETATION

ENVIRONMENTAL SHELTER

ECOLOGICAL RESEARCH STATION

LIGHTHOUSE PROMONTORY

SAILING CLUB

**CYCLING / HIKING** 



#### THE SPIT draft master plan



#### EMERGENT LANDSCAPES ON MAN-MADE LAND



**REMOTE OUTPOSTS & REFUGE** 

#### THE BAY, THE BRIDGE AND WETLAND

EAST-WEST CONNECTION & 20-HECTARE GREEN FILTER

BAY WETLAND PROTECTED WATERCOURSE POTENTIAL CANOE & KAYAK TRAINING COURSE BREAKWATER ISLANDS RELOCATED BOAT CLUBS REFRESHED PARK AREAS

**BAY BRIDGE & BREAKWATERS** 



#### ASHBRIDGE'S BAY draft master plan

LAKE ONTARIO

O

**BAY BRIDGE, WATERCOURSE AND WETLAND** 

14

#### WATERCOURSE & SPECTATOR ISLANDS

ALLA P

## ANEW, GREEN FILLER



<u>10 an in O</u>



1.11

141

the A

#### **EXISTING USES MAINTAINED**

Setter Ba

1.00

**EXISTING CANOPY PRESERVED** 

#### **BOARDWALK "REFRESHED"**

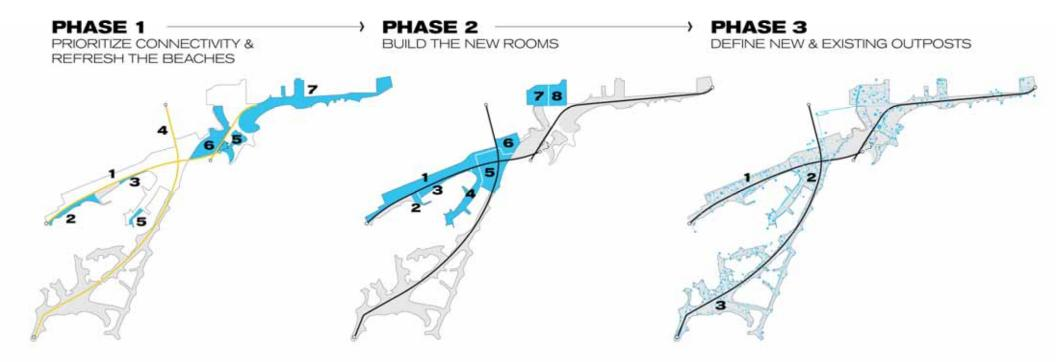
### IMPLEMENTATION

#### IMPLEMENTATION WILL TAKE TIME

ensure both early successes and long-term sustainability with smart phasing and economic planning

create a park that will be explored and enjoyed in all seasons and be compelling over time

#### **CONCEPTUAL PHASING**



- 1. TRANSECTS: EASTERN GAP TO WOODBINE BEACH
- 2. CHERRY BEACH IMPROVEMENTS
- 3. NEW BEACHES AT NORTH SHORE
- 4. LESLIE STREET GREENING (BY OTHERS)
- 5. RELOCATED AND RENOVATED BOAT CLUBS
- 6. THE BAY WETLAND (WITH TORONTO WATER)
- 7. EASTERN BEACHES IMPROVEMENTS

- 1. THE BAR
- 2. DON GREENWAY PROMONTORY
- 3. THE NORTHSHORE BOAT CLUBS
- 4. THE MARINA PENINSULA
- 5. THE BASELANDS
- 6. SAND FILTER GARDEN (BY OTHERS)
- 7. PUMPHOUSE PARK (BY OTHERS)
- 8. PERFORMANCE ROOM AT WOODBINE PARK

- 1. NEW OUTPOSTS AND TRAILS IN THE BAR
- 2. NEW SIGNAGE AND WAYFINDING ELEMENTS IN THE BASELANDS
- 3. SIGNAGE AND OUTLOOKS IN TTP

## lake ontario park will be:

# regional greenway, lake filter and wildlife habitat

humber valley

don valle

lake ontario park

## world class, signature park for the whole city

### wild landscapes

S. M. Headling

## vibrant lakefront

## "big nature," water sports,

#### recreation and culture

## NEXT STEPS FOR LOP

- **1 MASTER PLAN COMPLETION**
- 2 PHASE 1 PROJECT IDENTIFIED
- **3 CONTINUE AGENCY, STAKEHOLDER & PUBLIC CONSULTATION**
- **4 TECHNICAL STUDIES**
- **5 PERMITTING & APPROVALS**

# COMMUNICATION & FEEDBACK

waterfront toronto

416.214.1344 www.waterfrontoronto.ca

