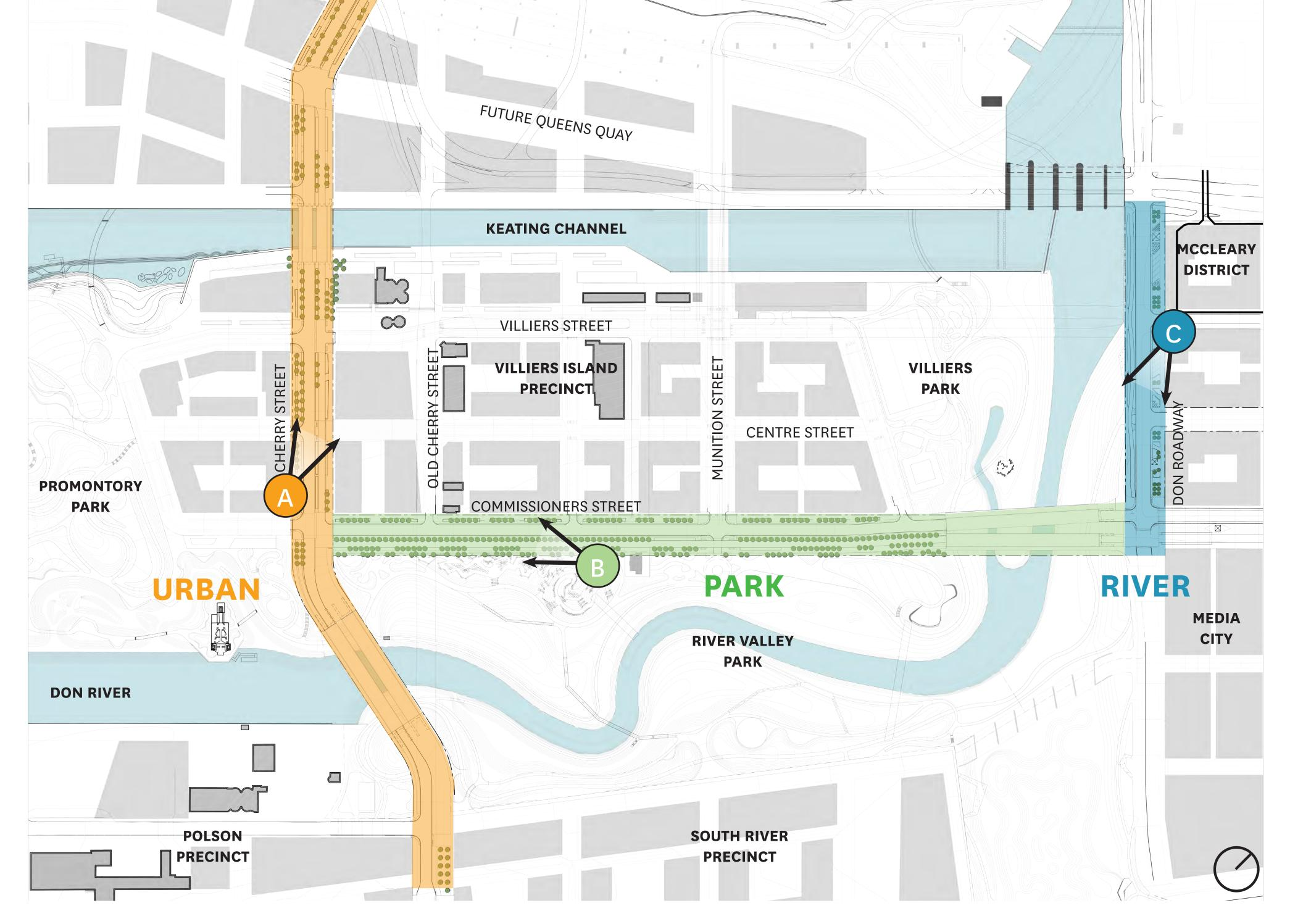
LANDS **FLOOD PROTECTION**

CONSTRUCTING A NEIGHBOURHOOD IDENTITY

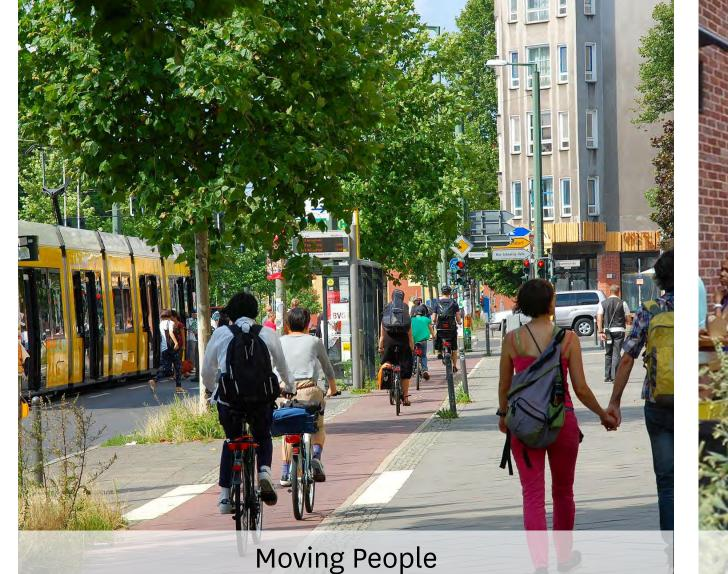
Street Identities





Bringing life to the street...








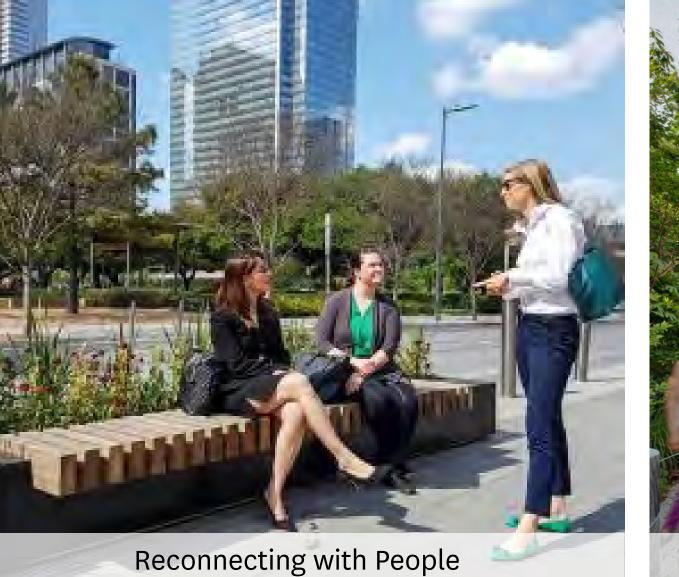
Creating opportunities for...








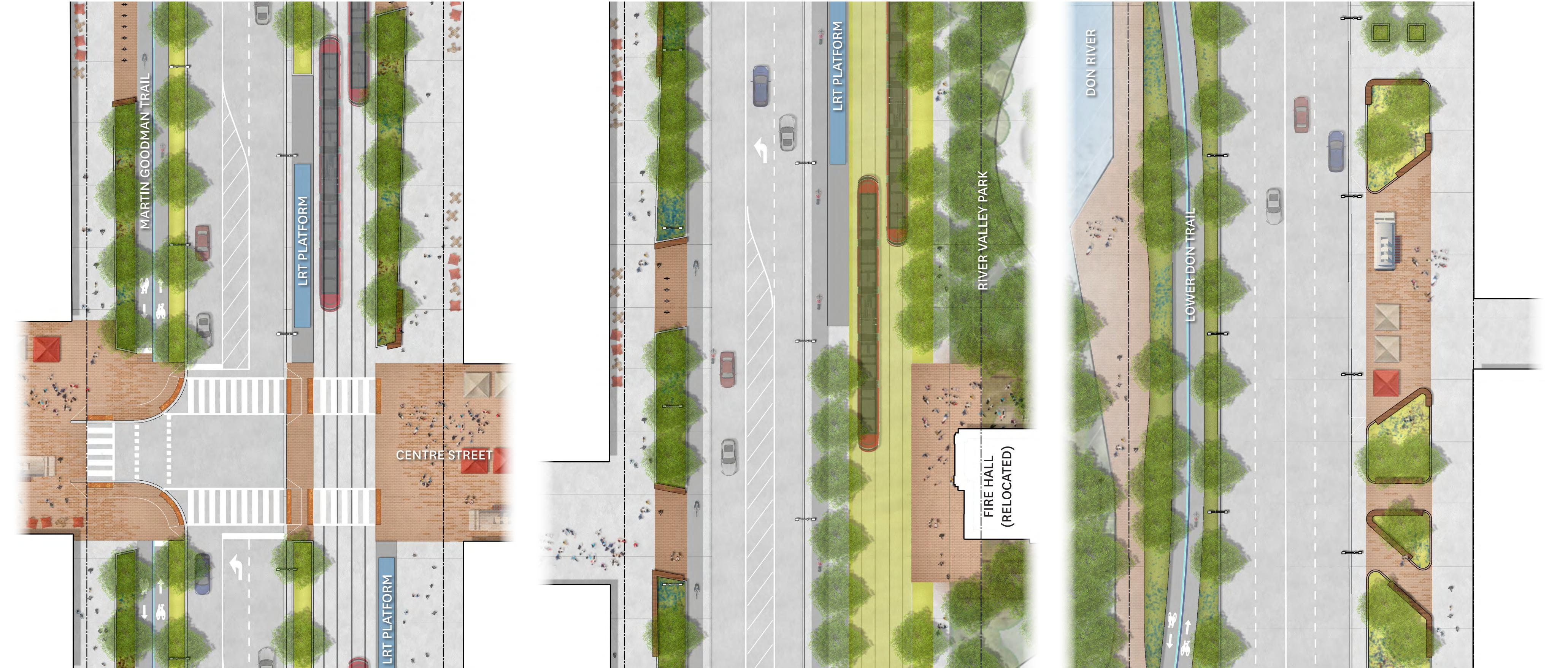


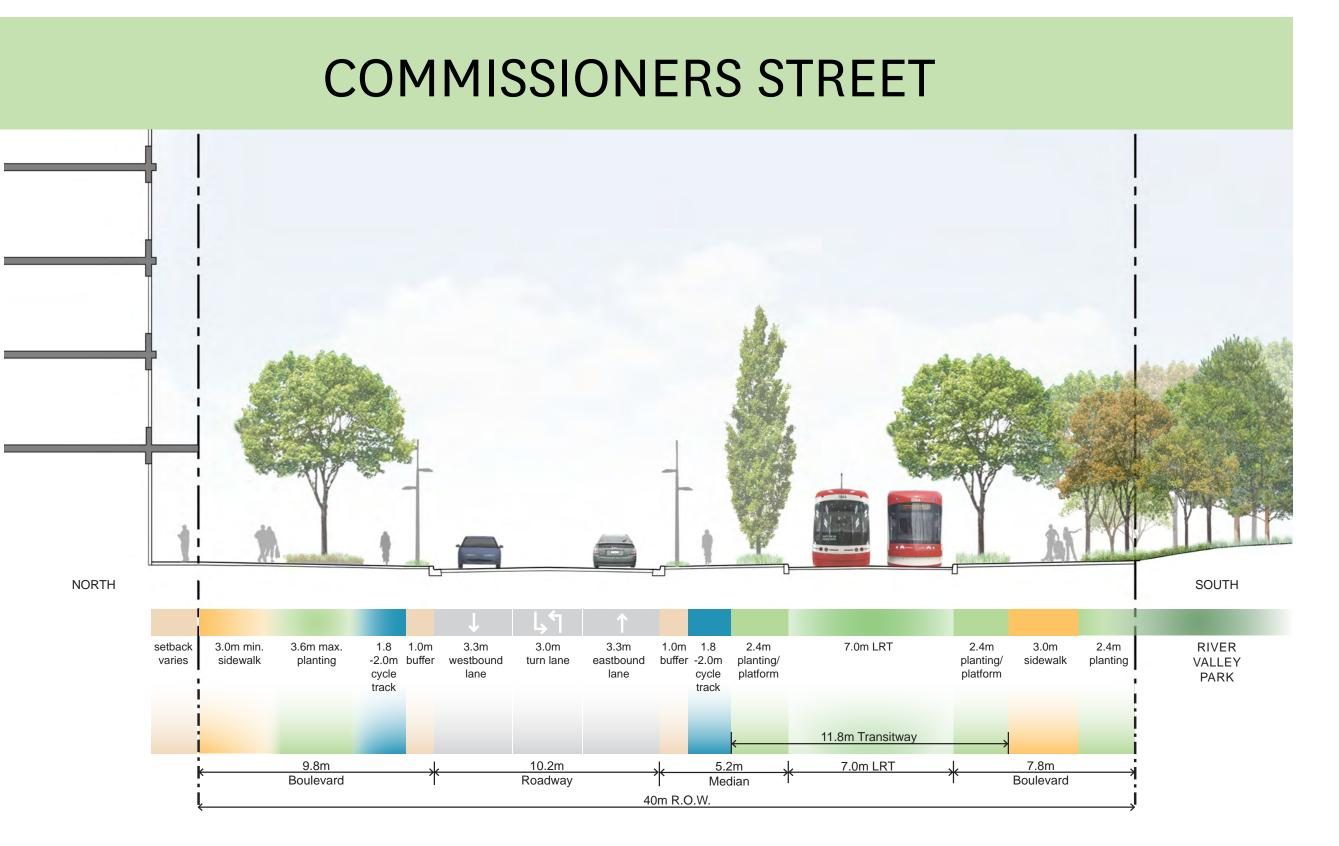


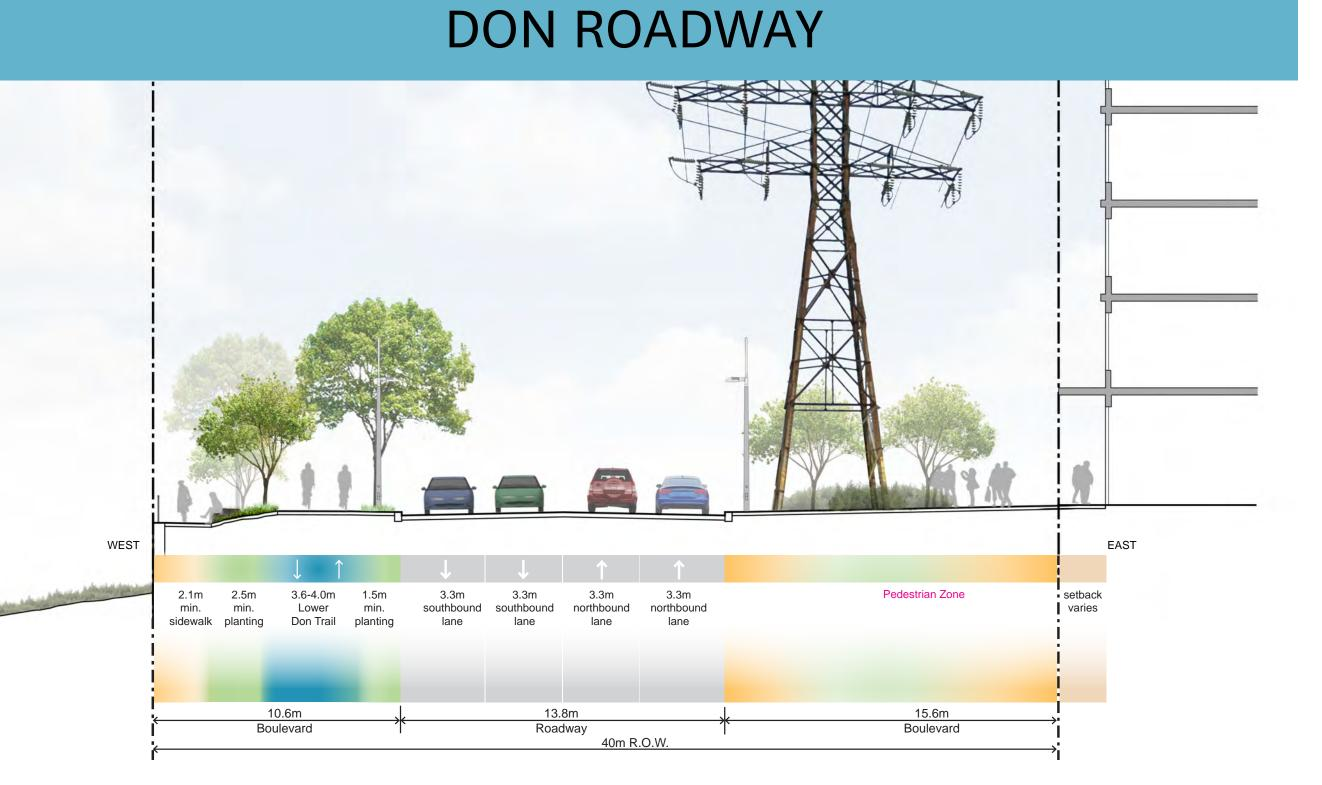


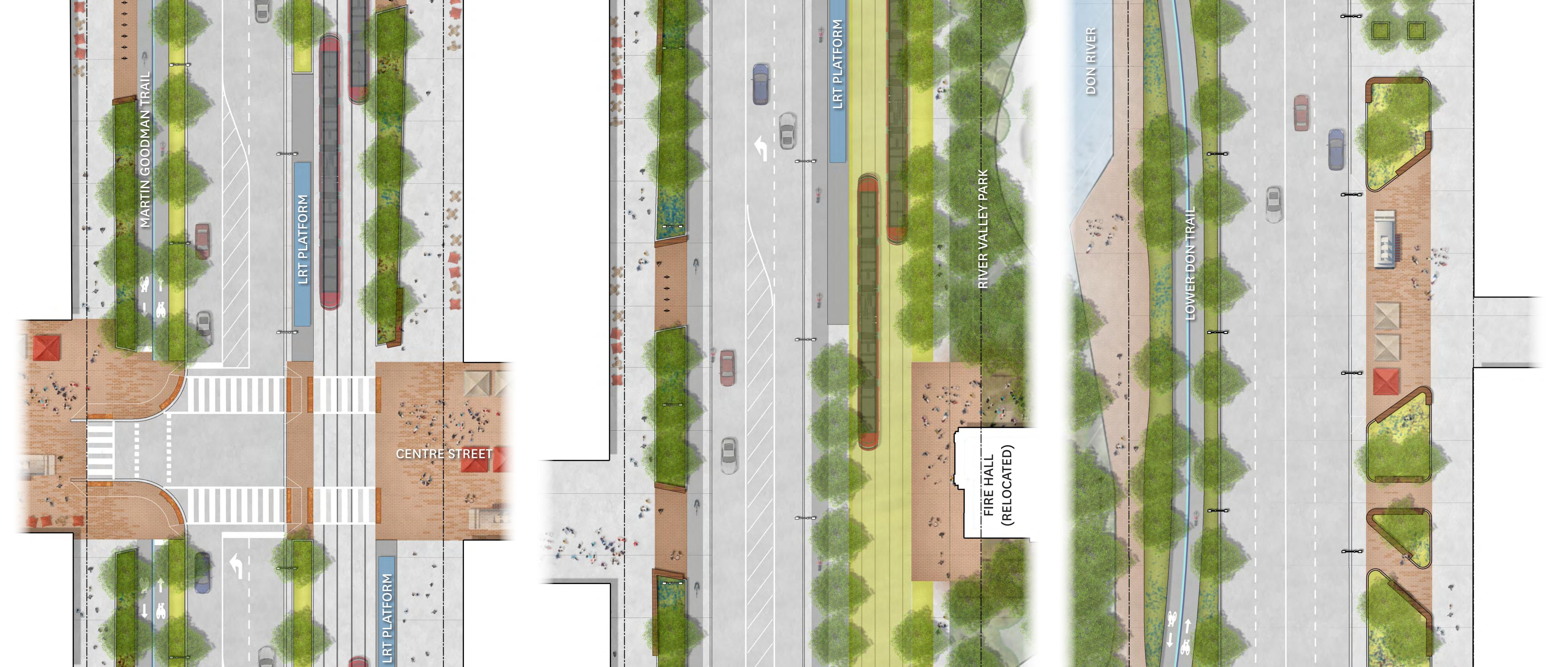
CHERRY STREET

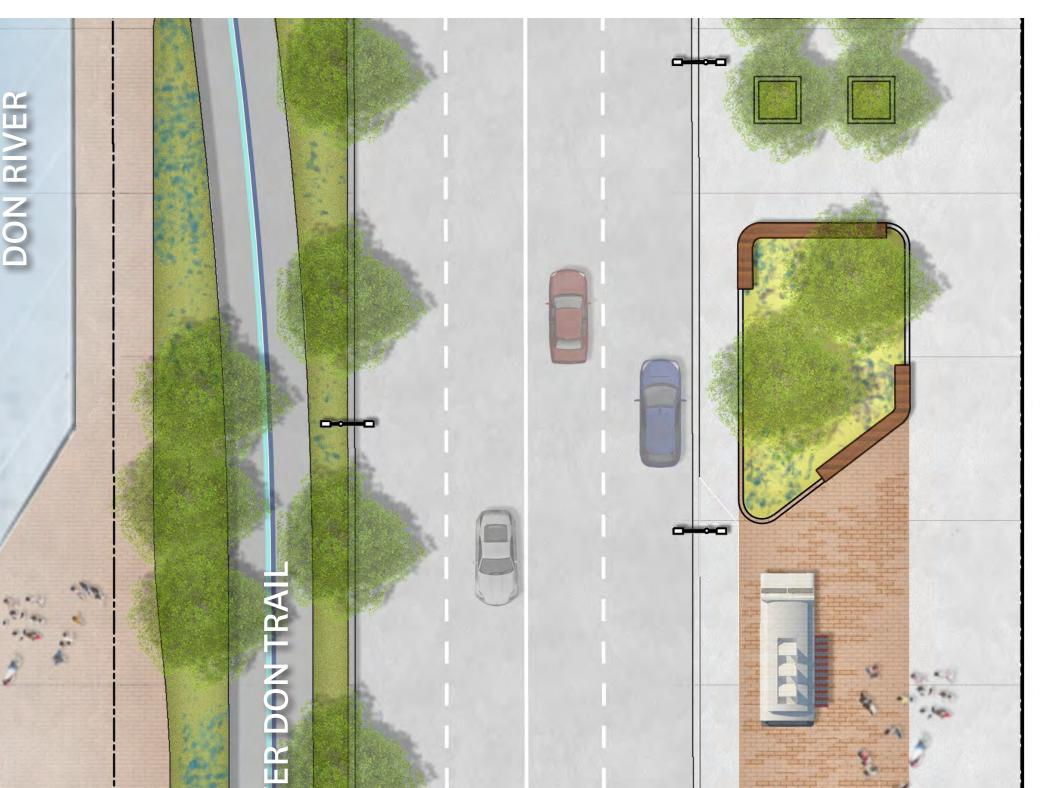












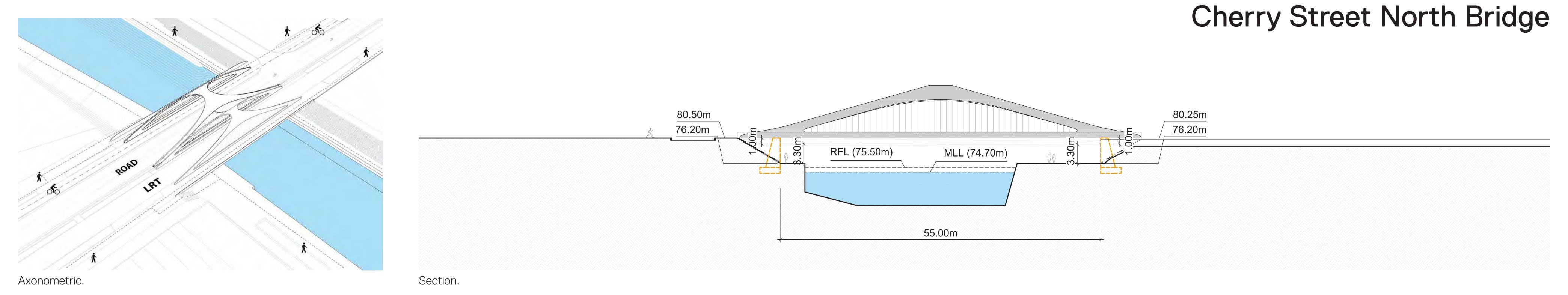




At Waterfront Toronto, we work with our partners at the City of Toronto, Province of Ontario and Government of Canada.

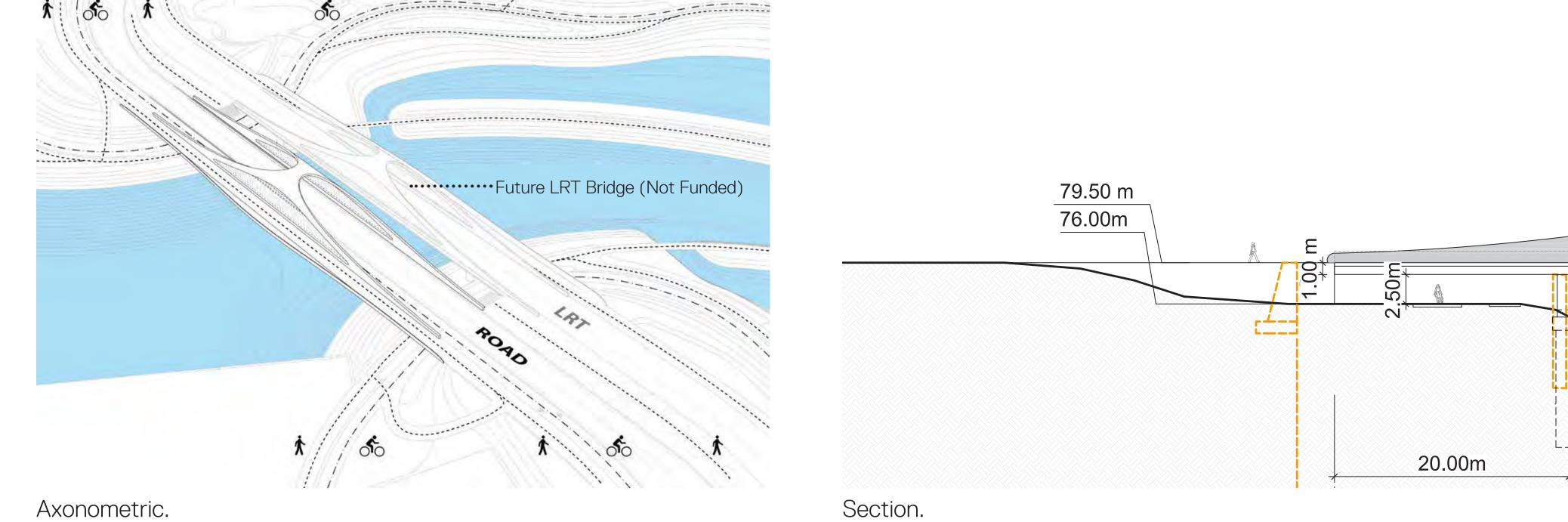
DNDTLANDS **FLOOD PROTECTION**

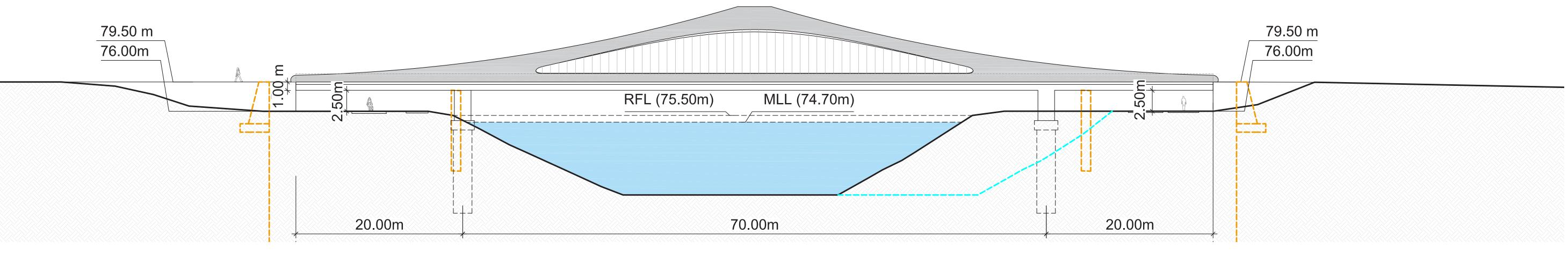


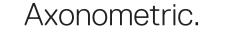





Cherry Street South Bridge







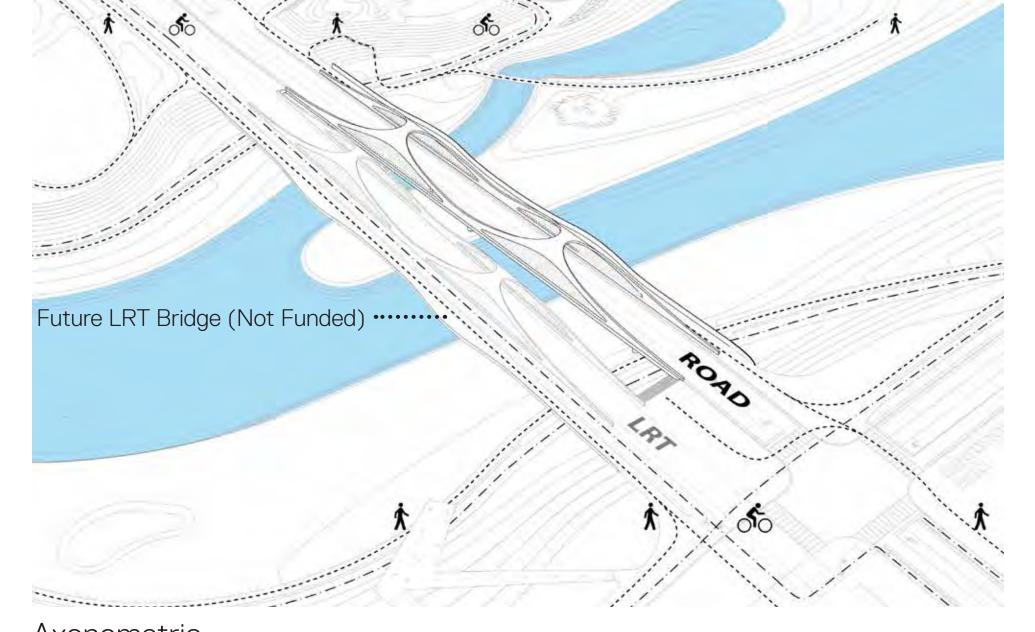



Commissioners Street Bridge

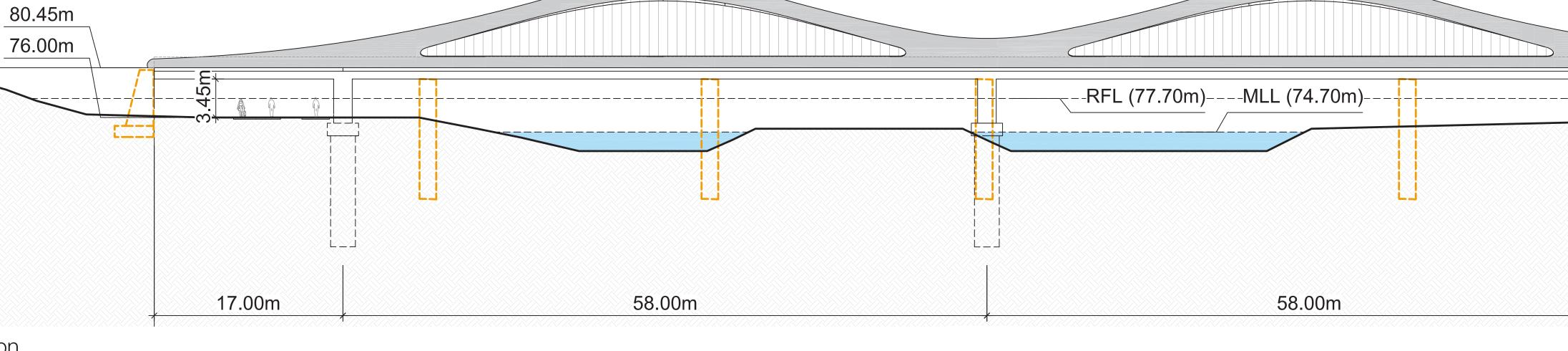
17.00m

80.25m

75.75m







Axonometric.

WATERFRONToronto



Section.

At Waterfront Toronto, we work with our partners at the City of Toronto, Province of Ontario and Government of Canada.